Amended Acknowledgment and Amended Notice of Acknowledgment of Acceptance of R.S. 2477 Right-of-Way Grant Entry 2007014360 Book 1068 Page 910-915 \$0.00 27-DEC-07 11:34 RANDY \$IMMON\$ RECORDER, UINTAH COUNTY, UTAH GOVERNOR OF THE STATE OF UTAH STATE CAPITOL COMPLEX E220 F0 BOX 14220 Rec By: TONYA ATWOOD , DEPUTY

THE STATE OF UTAH

Entry 2007014360 Book 1068 Page 910

TO ALL WHOM THESE PRESENTS SHALL COME, Greeting:

Know ye, This is an Amended Acknowledgment and Amended Notice of Acknowledgment made under Utah Code Sections 72-5-309 through 310 inclusive, that the grant of the United States of America of "the right of way for the construction of highways over public lands, not reserved for public uses" under United States Revised Statutes 2477 (43 U.S.C. Section 932 (repealed October 21, 1976, with proviso recognizing the validity of rights-of-way already established)) was accepted for and on behalf of the State of Utah and its political subdivision Uintah County as it pertains to the highway located in Uintah County known as Bitter Creek Cutoff Road; County Road Number: 4140; State Geographic Information Database (SGID) Road Identification Number: RD240545. Total road length is 1.47 miles more or less.

This Amended Acknowledgment and Amended Notice of Acknowledgment supersedes the information contained in the Acknowledgment recorded at Ent 2006012464, Bk 1006, Beg Pg 882.

The reason for this Amended Acknowledgment and Amended Notice of Acknowledgment includes, but is not limited to, the fact that the road was constructed, mechanically, or by continuous use as a public highway for a period of at least ten years, over public lands not reserved for public uses, prior to the earlier of (a) the October 21, 1976 repeal of R.S. 2477 or (b) the date the servient estate was reserved for public uses.

This Amended Acknowledgment and Amended Notice of Acknowledgment applies only to the segments of the road that traverse land owned by the Bureau of Land Management, United States Department of the Interior, and does not apply to segments of the road that traverse land owned by any other person or entity. The State of Utah and its political subdivisions reserve the right to make further acknowledgments and notices of acknowledgment with regard to road segments that traverse land owned by other entities, including the United States of America, through one or more of its agencies.

A printed copy of a map showing the location of the road in said county is appended hereto as "Attachment 1," a printed copy of representative photos of the road is appended hereto as "Attachment 2," a printed copy of a description of the beginning and ending points of the entire road together with a list of Townships, Ranges and Sections that may be traversed by the road in said county is appended hereto as "Attachment 3," and a printed copy of the Road Centerline Description Cover Page(s) is appended hereto as "Attachment 4." The Appendices listed in "Attachment 4" that contain the actual road centerline descriptions are incorporated herein by reference.

A printed copy of this Amended Acknowledgment and Amended Notice of Acknowledgment, together with its Attachments and Appendices, may be viewed and/or obtained at the office of the Utah State Archives.

FinalNotice

Page 1 of 2 SGID Road Identification Number RD_ID: RD240545

An electronic copy of this Amended Acknowledgment and Amended Notice of Acknowledgment, together with its Attachments and Appendices, may be viewed and/or downloaded as read-only PDF (Portable Document Format) files via the Internet at http://recorded2477roads.utah.gov.

The owner of the servient estate in the land underlying the road-segments subject to this Amended Acknowledgment and Amended Notice is believed to be the United States of America through one or more of its agencies. Any of such agencies or any other person with a servient ownership claim or a competing dominant estate right-of-way ownership claim, may file a petition in the State District Court for Salt Lake County for a decision regarding the correctness of this Amended Acknowledgment. A claimant shall file a petition within sixty (60) days after receipt of this Notice.

In Witness Whereof, I, John Harja, the official designee of the Governor of the State of Utah, in conformity to the laws of the State (Utah Code Sections 72-5-308 through 310 inclusive), have caused this Amended Acknowledgment and Amended Notice of Acknowledgment to be made.


Signed by my hand in Salt Lake City, Utah, the the day of Seconber, 200 4.

By the Governor's Designee

CERTIFICATION

State of Utah)	
	•	SS
County of Salt Lake)	

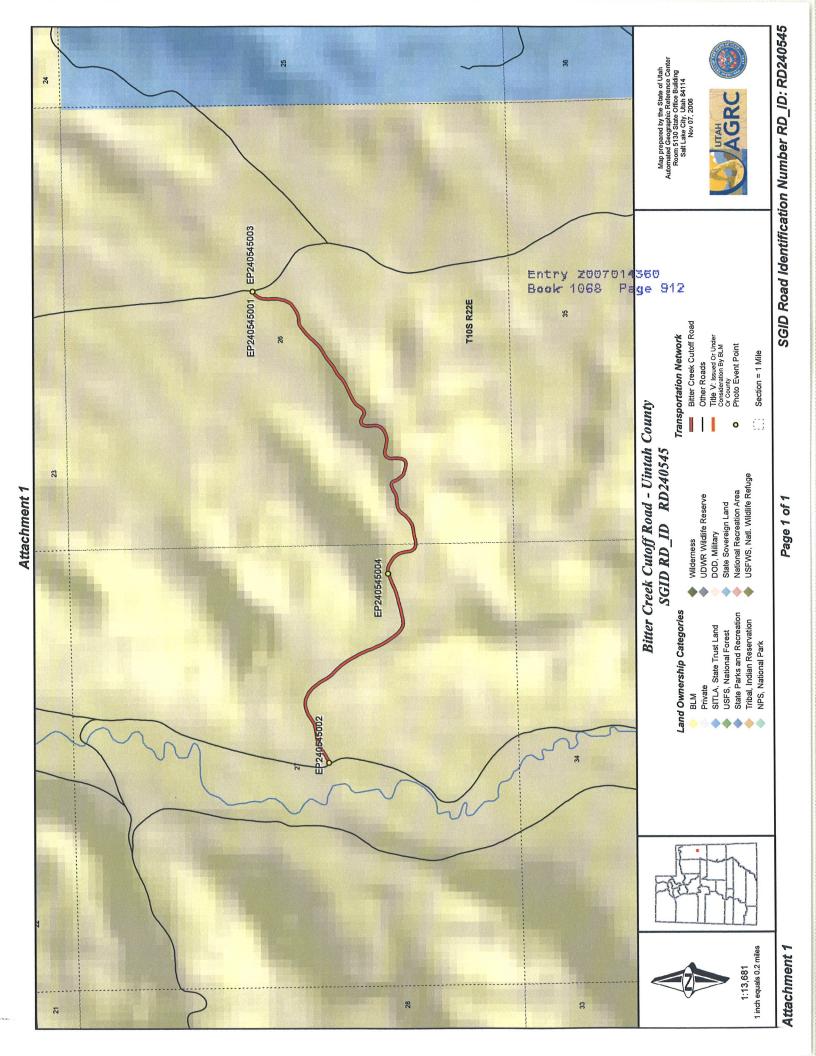
I hereby certify that the signer of the foregoing document, John Harja, is personally known by me, has made a voluntary signature and taken an oath stating that he is the official designee of the Governor of the State of Utah and is authorized to sign this document on the Governor's behalf pursuant to Utah Code Section 72-5-309. He further vouched that, based upon information and belief, the facts alleged therein are true.



Dated this <u>7th</u> day of <u>December</u>, 200<u>7</u>. <u>Pamela Z. Blackkaw</u> Notary Public


FinalNotice

Page 2 of 2 SGID Road Identification Number RD ID: RD240545



Attachment 2

Entry 2007014360 Book 1068 Page 915



Page 1 of 1 SGID Road Identification Number RD_ID: RD240545

Entry 2007014360 Book 1068 Page 914

Attachment 3

Beginning & Ending Points and Township, Range, and Section References For:

Popular Name: Bitter Creek Cutoff Road County: Uintah County Road Number: 4140 State Geographic Information Database (SGID) Road Identification Number: RD240545. Total Road Length: 1.47 miles more or less.

Beginning at a point on the road centerline located at 39 degrees 55 minutes 07.41 seconds North Latitude and -109 degrees 25 minutes 32.75 seconds West Longitude, which can be converted to mapping accuracy State Plane Utah Central Zone NAD 83 feet coordinates of X = 2,222,119.1 feet and Y = 7,145,865.2 feet based on the US Survey Foot conversion.

Ending at a point on the road centerline located at 39 degrees 55 minutes 15.33 seconds North Latitude and -109 degrees 24 minutes 20.15 seconds West Longitude, which can be converted to mapping accuracy State Plane Utah Central Zone NAD 83 feet coordinates of X = 2,227,754.9 feet and Y = 7,146,797.8 feet based on the US Survey Foot conversion.

This road may traverse:

Township 10 South Range 22 East, Section(s) 26,27, Salt Lake Base & Meridian See Attachment 1 above for a cartographic depiction of the course of this road.

Attachment 4 Road Centerline Description Cover Page(s)

Popular Name: Bitter Creek Cutoff Road County: Uintah County Road Number: 4140 State Geographic Information Database (SGID) Road Identification Number: RD240545. Total Road Length: 1.47 miles more or less.

Centerline Descriptions Of Road-Segments That Cross Over Federally Owned Land, Derived From Global Positioning System Data And Cross-checked against USGS Digital Orthophoto Quadrangles Compiled By The Utah Automated Geographic Reference Center And Entered Into The State Geographic Information Database (SGID).

Road-Segments Listed by SGID Road Identification Number (RD_ID)	Road-Segment Numbers	Believed Ownership Of Servient Estate	Approximate Segment Length	See Attached Appendix
RD240545	001	BLM	1.47 Miles	Α
		Total Road Length	1.47	

.

* Indicates that a Title V permit will be requested, is in process, or has been issued.

[†] Indicates that road-segments crossing Forest Service land are under consideration by the state and county as of the date of this Amended Acknowledgment and Amended Notice of Acknowledgment.

Appendix A to Attachment 4

Popular Name: Bitter Creek Cutoff Road County: Uintah County Road Number: 4140 State Geographic Information Database (SGID) Road Identification Number: RD240545. Road-Segment Number: 001 Road-Segment Length: 1.47 miles more or less. Believed owner of the land underlying this road-segment is: Bureau of Land Management.

The following description is based upon the geographic coordinate system using the NAD83 Datum. The source is GPS mapping grade data as indicated in the metadata and/or the transportation data model of the State of Utah Geographic Information Database (SGID).

The road-segment itself is the monument that is identified by its physical presence on the land. The location of said physical presence is closely approximated by mapping grade Global Positioning System (GPS) data. Said data are checked against the corresponding gray-scale 1-meter Digital Orthophoto Quadrangles published by the United States Geological Survey (USGS) to verify a reasonable degree of accuracy. In circumstances where accurate satellite signal acquisition is not possible, such as deep, narrow canyons or under a canopy of dense foliage, or where very sharp curves in the road make accuracy questionable, such portions of the road were digitized from the corresponding gray-scale 1-meter Digital Orthophoto Quadrangles published by the United States Geological Survey (USGS).

This road-segment may traverse: Township 10 South Range 22 East, Section(s) 26,27, Salt Lake Base & Meridian

The following description closely approximates the location of the centerline of the physical monument (Bitter Creek Cutoff Road)-- Segment 001 based on mapping grade Global Positioning System (GPS) data as defined above:

Beginning at a point on the road center line located at 39 degrees 55 minutes 07.41 seconds North Latitude and -109 degrees 25 minutes 32.75 seconds West Longitude, which can be converted to mapping accuracy State Plane Utah Central Zone NAD 83 feet coordinates of X = 2,222,119.1 feet and Y = 7,145,865.2 feet; thence the following courses along the said road center line:

thence North 58 Degrees 07 Minutes 48 Seconds East21.9 feetthence North 63 Degrees 06 Minutes 59 Seconds East3.7 feetthence North 65 Degrees 03 Minutes 29 Seconds East17.3 feetthence North 64 Degrees 54 Minutes 23 Seconds East9.4 feetthence North 64 Degrees 46 Minutes 36 Seconds East10.1 feetthence North 58 Degrees 56 Minutes 20 Seconds East14.1 feetthence North 58 Degrees 03 Minutes 20 Seconds East16.5 feetthence North 59 Degrees 03 Minutes 34 Seconds East18.7 feetthence North 57 Degrees 35 Minutes 58 Seconds East21.7 feetthence North 57 Degrees 12 Minutes 37 Seconds East29.9 feet

thence North 57 Degrees 33 Minutes 23 Seconds East 33.3 feet thence North 60 Degrees 47 Minutes 42 Seconds East 32.6 feet thence North 64 Degrees 56 Minutes 50 Seconds East 32.2 feet thence North 71 Degrees 26 Minutes 08 Seconds East 31.4 feet thence North 78 Degrees 57 Minutes 10 Seconds East 31.7 feet thence North 83 Degrees 08 Minutes 42 Seconds East 31.7 feet thence North 81 Degrees 58 Minutes 11 Seconds East 31.8 feet thence North 80 Degrees 31 Minutes 09 Seconds East 30.9 feet thence North 78 Degrees 36 Minutes 41 Seconds East 30.8 feet thence North 73 Degrees 23 Minutes 48 Seconds East 30.4 feet thence North 64 Degrees 49 Minutes 04 Seconds East 29.7 feet thence North 58 Degrees 04 Minutes 26 Seconds East 30.1 feet thence North 55 Degrees 16 Minutes 23 Seconds East 29 feet thence North 55 Degrees 06 Minutes 26 Seconds East 29.5 feet thence North 59 Degrees 51 Minutes 16 Seconds East 28.4 feet thence North 64 Degrees 54 Minutes 23 Seconds East 28.2 feet thence North 70 Degrees 23 Minutes 29 Seconds East 27.8 feet thence North 73 Degrees 38 Minutes 30 Seconds East 27.3 feet thence North 81 Degrees 44 Minutes 17 Seconds East 28.5 feet thence North 86 Degrees 34 Minutes 14 Seconds East 30.2 feet thence South 82 Degrees 21 Minutes 38 Seconds East 30.8 feet thence South 75 Degrees 32 Minutes 37 Seconds East 30.9 feet thence South 67 Degrees 11 Minutes 51 Seconds East 31.8 feet thence South 58 Degrees 59 Minutes 22 Seconds East 35.3 feet thence South 51 Degrees 58 Minutes 01 Seconds East 38.1 feet thence South 46 Degrees 45 Minutes 01 Seconds East 37.1 feet thence South 41 Degrees 24 Minutes 35 Seconds East 37.4 feet thence South 39 Degrees 08 Minutes 18 Seconds East 36.6 feet thence South 34 Degrees 17 Minutes 09 Seconds East 37.6 feet thence South 31 Degrees 21 Minutes 49 Seconds East 39.4 feet thence South 29 Degrees 17 Minutes 09 Seconds East 42 feet thence South 33 Degrees 23 Minutes 51 Seconds East 42.7 feet thence South 39 Degrees 23 Minutes 27 Seconds East 42.7 feet thence South 43 Degrees 42 Minutes 00 Seconds East 41.1 feet thence South 44 Degrees 59 Minutes 53 Seconds East 41.5 feet thence South 43 Degrees 42 Minutes 01 Seconds East 41.1 feet thence South 42 Degrees 03 Minutes 59 Seconds East 40.9 feet thence South 36 Degrees 54 Minutes 54 Seconds East 41.3 feet thence South 33 Degrees 21 Minutes 42 Seconds East 40.3 feet thence South 30 Degrees 48 Minutes 26 Seconds East 40.7 feet thence South 30 Degrees 00 Minutes 20 Seconds East 40.4 feet thence South 29 Degrees 35 Minutes 59 Seconds East 40.3 feet thence South 28 Degrees 46 Minutes 42 Seconds East 39.9 feet thence South 27 Degrees 56 Minutes 39 Seconds East 39.6 feet thence South 25 Degrees 09 Minutes 38 Seconds East 39 feet thence South 22 Degrees 01 Minutes 41 Seconds East 38.1 feet thence South 20 Degrees 20 Minutes 40 Seconds East 37.4 feet thence South 21 Degrees 50 Minutes 03 Seconds East 36.7 feet thence South 25 Degrees 29 Minutes 30 Seconds East 36.3 feet

thence South 26 Degrees 11 Minutes 05 Seconds East 36.1 feet thence South 26 Degrees 53 Minutes 00 Seconds East 35.9 feet thence South 29 Degrees 44 Minutes 02 Seconds East 35.4 feet thence South 32 Degrees 29 Minutes 49 Seconds East 34.5 feet thence South 35 Degrees 13 Minutes 15 Seconds East 34.4 feet thence South 36 Degrees 30 Minutes 41 Seconds East 33.3 feet thence South 36 Degrees 30 Minutes 41 Seconds East 33.3 feet thence South 36 Degrees 15 Minutes 37 Seconds East 32.4 feet thence South 39 Degrees 39 Minutes 04 Seconds East 30.5 feet thence South 46 Degrees 12 Minutes 48 Seconds East 29.7 feet thence South 56 Degrees 04 Minutes 51 Seconds East 28.6 feet thence South 63 Degrees 08 Minutes 14 Seconds East 27.3 feet thence South 73 Degrees 53 Minutes 20 Seconds East 26.7 feet thence South 82 Degrees 35 Minutes 05 Seconds East 26.8 feet thence North 86 Degrees 55 Minutes 20 Seconds East 27.3 feet thence North 81 Degrees 22 Minutes 16 Seconds East 29.5 feet thence North 76 Degrees 42 Minutes 44 Seconds East 55.6 feet thence South 73 Degrees 37 Minutes 09 Seconds East 3.4 feet thence North 75 Degrees 22 Minutes 52 Seconds East 34.5 feet thence North 74 Degrees 51 Minutes 18 Seconds East 34.6 feet thence North 77 Degrees 16 Minutes 27 Seconds East 33.6 feet thence North 75 Degrees 38 Minutes 43 Seconds East 32.5 feet thence North 75 Degrees 12 Minutes 40 Seconds East 31.5 feet thence North 74 Degrees 45 Minutes 00 Seconds East 30.6 feet thence North 73 Degrees 38 Minutes 57 Seconds East 29.7 feet thence North 73 Degrees 17 Minutes 31 Seconds East 29.1 feet thence North 70 Degrees 35 Minutes 17 Seconds East 27.1 feet thence North 68 Degrees 32 Minutes 30 Seconds East 26.4 feet thence North 65 Degrees 29 Minutes 18 Seconds East 24.8 feet thence North 66 Degrees 53 Minutes 06 Seconds East 24.6 feet thence North 68 Degrees 02 Minutes 13 Seconds East 22.2 feet thence North 68 Degrees 03 Minutes 02 Seconds East 20.5 feet thence North 68 Degrees 25 Minutes 51 Seconds East 19 feet thence North 68 Degrees 43 Minutes 32 Seconds East 16.5 feet thence North 70 Degrees 01 Minutes 39 Seconds East 14.6 feet thence North 66 Degrees 39 Minutes 21 Seconds East 14.3 feet thence North 65 Degrees 14 Minutes 15 Seconds East 11.9 feet thence North 68 Degrees 54 Minutes 33 Seconds East 10.2 feet thence North 73 Degrees 25 Minutes 17 Seconds East 8.2 feet thence North 71 Degrees 14 Minutes 47 Seconds East 5.2 feet thence North 72 Degrees 19 Minutes 39 Seconds East 16.5 feet thence North 87 Degrees 53 Minutes 30 Seconds East 10.5 feet thence North 89 Degrees 40 Minutes 53 Seconds East 11.8 feet thence South 88 Degrees 59 Minutes 10 Seconds East 14.1 feet thence South 83 Degrees 20 Minutes 14 Seconds East 16.2 feet thence South 72 Degrees 32 Minutes 04 Seconds East 18.3 feet thence South 68 Degrees 20 Minutes 38 Seconds East 20.2 feet thence South 60 Degrees 52 Minutes 22 Seconds East 23.4 feet thence South 59 Degrees 35 Minutes 58 Seconds East 26.3 feet

thence South 56 Degrees 37 Minutes 42 Seconds East 26 feet thence South 51 Degrees 04 Minutes 51 Seconds East 25.4 feet thence South 45 Degrees 51 Minutes 13 Seconds East 24.8 feet thence South 37 Degrees 11 Minutes 17 Seconds East 26.2 feet thence South 29 Degrees 18 Minutes 26 Seconds East 27.8 feet thence South 22 Degrees 07 Minutes 11 Seconds East 28.3 feet thence South 14 Degrees 21 Minutes 16 Seconds East 27.1 feet thence South 11 Degrees 54 Minutes 38 Seconds East 26.1 feet thence South 08 Degrees 07 Minutes 06 Seconds East 24.2 feet thence South 10 Degrees 41 Minutes 39 Seconds East 23.7 feet thence South 19 Degrees 01 Minutes 48 Seconds East 21.5 feet thence South 29 Degrees 49 Minutes 47 Seconds East 20 feet thence South 41 Degrees 57 Minutes 07 Seconds East 19.8 feet thence South 56 Degrees 52 Minutes 42 Seconds East 20.8 feet thence South 71 Degrees 53 Minutes 00 Seconds East 21.8 feet thence South 84 Degrees 44 Minutes 46 Seconds East 13.5 feet thence South 86 Degrees 13 Minutes 58 Seconds East 9.2 feet thence North 87 Degrees 02 Minutes 20 Seconds East 21.3 feet thence North 78 Degrees 11 Minutes 58 Seconds East 21.4 feet thence North 76 Degrees 17 Minutes 20 Seconds East 21.2 feet thence North 79 Degrees 57 Minutes 14 Seconds East 23.3 feet thence North 78 Degrees 31 Minutes 00 Seconds East 25.4 feet thence North 80 Degrees 20 Minutes 47 Seconds East 24.3 feet thence North 82 Degrees 27 Minutes 26 Seconds East 23.5 feet thence North 80 Degrees 29 Minutes 33 Seconds East 22.6 feet thence North 76 Degrees 34 Minutes 20 Seconds East 24.6 feet thence North 69 Degrees 58 Minutes 58 Seconds East 28.2 feet thence North 57 Degrees 48 Minutes 56 Seconds East 28.6 feet thence North 59 Degrees 40 Minutes 35 Seconds East 26.9 feet thence North 50 Degrees 54 Minutes 57 Seconds East 27.8 feet thence North 47 Degrees 07 Minutes 43 Seconds East 27.2 feet thence North 44 Degrees 06 Minutes 51 Seconds East 23.4 feet thence North 36 Degrees 00 Minutes 30 Seconds East 27.7 feet thence North 37 Degrees 09 Minutes 27 Seconds East 24.8 feet thence North 47 Degrees 07 Minutes 43 Seconds East 27.2 feet thence North 49 Degrees 57 Minutes 46 Seconds East 27.7 feet thence North 74 Degrees 56 Minutes 16 Seconds East 32.2 feet thence North 80 Degrees 02 Minutes 38 Seconds East 35.3 feet thence North 84 Degrees 50 Minutes 42 Seconds East 42.8 feet thence North 88 Degrees 51 Minutes 47 Seconds East 23 feet thence North 82 Degrees 39 Minutes 54 Seconds East 21.5 feet thence North 72 Degrees 53 Minutes 56 Seconds East 21.6 feet thence North 64 Degrees 25 Minutes 42 Seconds East 19.2 feet thence North 58 Degrees 43 Minutes 04 Seconds East 19.1 feet thence North 57 Degrees 12 Minutes 37 Seconds East 21.4 feet thence North 61 Degrees 36 Minutes 32 Seconds East 22.3 feet thence North 69 Degrees 19 Minutes 42 Seconds East 21.7 feet thence North 75 Degrees 12 Minutes 40 Seconds East 21 feet thence South 89 Degrees 20 Minutes 50 Seconds East 19.4 feet thence South 68 Degrees 19 Minutes 38 Seconds East 18.4 feet thence South 41 Degrees 41 Minutes 48 Seconds East 18.4 feet thence South 17 Degrees 50 Minutes 38 Seconds East 19.6 feet thence South 24 Degrees 51 Minutes 22 Seconds East 16.6 feet thence South 27 Degrees 17 Minutes 55 Seconds East 20.2 feet thence South 39 Degrees 53 Minutes 52 Seconds East 31.9 feet thence South 35 Degrees 14 Minutes 16 Seconds East 21.2 feet thence South 44 Degrees 00 Minutes 59 Seconds East 20.4 feet thence South 57 Degrees 22 Minutes 09 Seconds East 21.1 feet thence South 66 Degrees 32 Minutes 10 Seconds East 21.2 feet thence South 72 Degrees 54 Minutes 56 Seconds East 23 feet thence South 74 Degrees 59 Minutes 48 Seconds East 24.8 feet thence South 75 Degrees 53 Minutes 51 Seconds East 23.7 feet thence South 81 Degrees 57 Minutes 09 Seconds East 22.6 feet thence North 87 Degrees 51 Minutes 47 Seconds East 20.7 feet thence North 70 Degrees 01 Minutes 39 Seconds East 19.5 feet thence North 51 Degrees 31 Minutes 27 Seconds East 17.5 feet thence North 36 Degrees 09 Minutes 02 Seconds East 18.8 feet thence North 24 Degrees 56 Minutes 05 Seconds East 19.2 feet thence North 13 Degrees 04 Minutes 26 Seconds East 21.2 feet thence North 05 Degrees 33 Minutes 32 Seconds East 22.4 feet thence North 00 Degrees 28 Minutes 38 Seconds East 23.6 feet thence North 04 Degrees 31 Minutes 25 Seconds West 22.4 feet thence North 03 Degrees 00 Minutes 07 Seconds West 21 feet thence North 01 Degrees 16 Minutes 23 Seconds West 19.7 feet thence North 04 Degrees 58 Minutes 18 Seconds East 17.8 feet thence North 22 Degrees 03 Minutes 42 Seconds East 18.1 feet thence North 33 Degrees 55 Minutes 50 Seconds East 18.7 feet thence North 51 Degrees 10 Minutes 51 Seconds East 18.4 feet thence North 64 Degrees 58 Minutes 45 Seconds East 18.1 feet thence North 84 Degrees 11 Minutes 21 Seconds East 17.1 feet thence South 85 Degrees 23 Minutes 28 Seconds East 19.1 feet thence South 77 Degrees 35 Minutes 38 Seconds East 20.9 feet thence South 77 Degrees 37 Minutes 07 Seconds East 23.9 feet thence South 78 Degrees 43 Minutes 34 Seconds East 26.1 feet thence South 82 Degrees 16 Minutes 57 Seconds East 28.2 feet thence South 82 Degrees 46 Minutes 08 Seconds East 27.5 feet thence North 89 Degrees 40 Minutes 53 Seconds East 27.2 feet thence North 80 Degrees 27 Minutes 06 Seconds East 26.6 feet thence North 74 Degrees 53 Minutes 55 Seconds East 24.4 feet thence North 67 Degrees 12 Minutes 07 Seconds East 20.6 feet thence North 62 Degrees 39 Minutes 02 Seconds East 18 feet thence North 58 Degrees 00 Minutes 22 Seconds East 18.1 feet thence North 49 Degrees 30 Minutes 08 Seconds East 19.3 feet thence North 42 Degrees 08 Minutes 12 Seconds East 20.9 feet thence North 32 Degrees 40 Minutes 12 Seconds East 22.3 feet thence North 24 Degrees 38 Minutes 39 Seconds East 21 feet thence North 13 Degrees 13 Minutes 02 Seconds East 18.2 feet thence North 08 Degrees 46 Minutes 18 Seconds East 16.6 feet

thence North 02 Degrees 28 Minutes 46 Seconds West 17.4 feet thence North 07 Degrees 19 Minutes 10 Seconds West 18.8 feet thence North 09 Degrees 37 Minutes 41 Seconds West 20.3 feet thence North 07 Degrees 40 Minutes 14 Seconds West 20.5 feet thence North 00 Degrees 19 Minutes 06 Seconds West 19 feet thence North 05 Degrees 10 Minutes 26 Seconds East 17.1 feet thence North 14 Degrees 45 Minutes 00 Seconds East 17.7 feet thence North 25 Degrees 46 Minutes 37 Seconds East 17.9 feet thence North 42 Degrees 27 Minutes 01 Seconds East 17.9 feet thence North 64 Degrees 07 Minutes 17 Seconds East 16.7 feet thence North 81 Degrees 01 Minutes 44 Seconds East 15.3 feet thence South 79 Degrees 46 Minutes 45 Seconds East 14.4 feet thence South 71 Degrees 01 Minutes 41 Seconds East 13.9 feet thence South 68 Degrees 00 Minutes 43 Seconds East 13.8 feet thence South 61 Degrees 30 Minutes 27 Seconds East 15 feet thence South 59 Degrees 21 Minutes 16 Seconds East 17.2 feet thence South 63 Degrees 45 Minutes 11 Seconds East 18.3 feet thence South 82 Degrees 02 Minutes 32 Seconds East 18.2 feet thence North 83 Degrees 58 Minutes 15 Seconds East 16.5 feet thence North 66 Degrees 58 Minutes 01 Seconds East 15.3 feet thence North 52 Degrees 19 Minutes 56 Seconds East 15.7 feet thence North 44 Degrees 40 Minutes 53 Seconds East 17.6 feet thence North 34 Degrees 05 Minutes 59 Seconds East 21.5 feet thence North 29 Degrees 49 Minutes 22 Seconds East 23.5 feet thence North 36 Degrees 05 Minutes 52 Seconds East 24.9 feet thence North 45 Degrees 11 Minutes 19 Seconds East 26.2 feet thence North 54 Degrees 18 Minutes 04 Seconds East 27.8 feet thence North 60 Degrees 06 Minutes 13 Seconds East 27.9 feet thence North 62 Degrees 29 Minutes 00 Seconds East 26.6 feet thence North 64 Degrees 05 Minutes 35 Seconds East 25.8 feet thence North 63 Degrees 46 Minutes 30 Seconds East 25.5 feet thence North 65 Degrees 29 Minutes 18 Seconds East 24.8 feet thence North 65 Degrees 22 Minutes 37 Seconds East 22.3 feet thence North 63 Degrees 51 Minutes 38 Seconds East 22.6 feet thence North 63 Degrees 06 Minutes 59 Seconds East 23.5 feet thence North 65 Degrees 22 Minutes 37 Seconds East 22.3 feet thence North 63 Degrees 53 Minutes 08 Seconds East 21.9 feet thence North 63 Degrees 06 Minutes 59 Seconds East 19.8 feet thence North 55 Degrees 07 Minutes 08 Seconds East 17.9 feet thence North 52 Degrees 35 Minutes 19 Seconds East 16.9 feet thence North 44 Degrees 40 Minutes 53 Seconds East 15.8 feet thence North 45 Degrees 32 Minutes 12 Seconds East 15.5 feet thence North 45 Degrees 32 Minutes 12 Seconds East 15.5 feet thence North 44 Degrees 40 Minutes 53 Seconds East 15.8 feet thence North 50 Degrees 49 Minutes 41 Seconds East 15.2 feet thence North 54 Degrees 48 Minutes 22 Seconds East 13.2 feet thence North 55 Degrees 59 Minutes 29 Seconds East 11.8 feet thence North 65 Degrees 52 Minutes 32 Seconds East 12.2 feet thence North 58 Degrees 43 Minutes 04 Seconds East 13.4 feet

thence North 58 Degrees 43 Minutes 04 Seconds East 15.3 feet thence North 62 Degrees 35 Minutes 09 Seconds East 15.8 feet thence North 64 Degrees 07 Minutes 18 Seconds East 16.7 feet thence North 51 Degrees 23 Minutes 29 Seconds East 15.9 feet thence North 56 Degrees 56 Minutes 47 Seconds East 16.4 feet thence North 46 Degrees 31 Minutes 45 Seconds East 36 feet thence North 53 Degrees 12 Minutes 44 Seconds East 18.8 feet thence North 52 Degrees 48 Minutes 42 Seconds East 19.7 feet thence North 52 Degrees 13 Minutes 51 Seconds East 19.4 feet thence North 51 Degrees 18 Minutes 50 Seconds East 20.1 feet thence North 54 Degrees 59 Minutes 11 Seconds East 20.8 feet thence North 56 Degrees 56 Minutes 47 Seconds East 21.8 feet thence North 62 Degrees 21 Minutes 27 Seconds East 22.2 feet thence North 63 Degrees 51 Minutes 38 Seconds East 22.6 feet thence North 62 Degrees 02 Minutes 08 Seconds East 23.3 feet thence North 54 Degrees 53 Minutes 08 Seconds East 23.6 feet thence North 49 Degrees 46 Minutes 25 Seconds East 23.5 feet thence North 46 Degrees 22 Minutes 58 Seconds East 23.4 feet thence North 45 Degrees 49 Minutes 38 Seconds East 23.2 feet thence North 43 Degrees 30 Minutes 45 Seconds East 22.7 feet thence North 43 Degrees 32 Minutes 09 Seconds East 23.2 feet thence North 42 Degrees 20 Minutes 39 Seconds East 22.8 feet thence North 40 Degrees 00 Minutes 53 Seconds East 22.8 feet thence North 43 Degrees 27 Minutes 46 Seconds East 21.8 feet thence North 44 Degrees 40 Minutes 53 Seconds East 21.3 feet thence North 48 Degrees 34 Minutes 55 Seconds East 20.5 feet thence North 47 Degrees 53 Minutes 49 Seconds East 20.7 feet thence North 49 Degrees 59 Minutes 46 Seconds East 20 feet thence North 50 Degrees 27 Minutes 21 Seconds East 20.8 feet thence North 48 Degrees 43 Minutes 34 Seconds East 23 feet thence North 48 Degrees 25 Minutes 28 Seconds East 24.9 feet thence North 51 Degrees 57 Minutes 24 Seconds East 22 feet thence North 59 Degrees 12 Minutes 58 Seconds East 19.4 feet thence North 70 Degrees 37 Minutes 26 Seconds East 19.1 feet thence North 82 Degrees 54 Minutes 55 Seconds East 19.5 feet thence North 87 Degrees 50 Minutes 02 Seconds East 20.4 feet thence North 88 Degrees 45 Minutes 27 Seconds East 20.3 feet thence North 82 Degrees 01 Minutes 51 Seconds East 22.2 feet thence North 72 Degrees 37 Minutes 57 Seconds East 25.7 feet thence North 66 Degrees 34 Minutes 02 Seconds East 29.3 feet thence North 60 Degrees 09 Minutes 37 Seconds East 31.3 feet thence North 56 Degrees 58 Minutes 55 Seconds East 31.6 feet thence North 54 Degrees 29 Minutes 34 Seconds East 31.3 feet thence North 47 Degrees 50 Minutes 11 Seconds East 29.5 feet thence North 35 Degrees 31 Minutes 09 Seconds East 29.1 feet thence North 27 Degrees 21 Minutes 13 Seconds East 30.4 feet thence North 20 Degrees 22 Minutes 37 Seconds East 31.6 feet thence North 14 Degrees 25 Minutes 30 Seconds East 32.2 feet thence North 09 Degrees 21 Minutes 18 Seconds East 29.3 feet

thence North 04 Degrees 33 Minutes 39 Seconds East 27 feet thence North 00 Degrees 23 Minutes 52 Seconds East 26.3 feet thence North 01 Degrees 02 Minutes 36 Seconds West 25.9 feet thence North 01 Degrees 04 Minutes 55 Seconds West 24.6 feet thence North 01 Degrees 03 Minutes 10 Seconds West 25.6 feet thence North 00 Degrees 27 Minutes 21 Seconds East 24.3 feet thence North 04 Degrees 26 Minutes 43 Seconds East 23.7 feet thence North 08 Degrees 53 Minutes 33 Seconds East 24.6 feet thence North 13 Degrees 43 Minutes 04 Seconds East 25.7 feet thence North 22 Degrees 28 Minutes 41 Seconds East 24.6 feet thence North 29 Degrees 38 Minutes 07 Seconds East 22.3 feet thence North 38 Degrees 10 Minutes 56 Seconds East 18.4 feet thence North 45 Degrees 30 Minutes 43 Seconds East 16 feet thence North 49 Degrees 41 Minutes 41 Seconds East 13.3 feet thence North 57 Degrees 29 Minutes 09 Seconds East 10.5 feet thence North 58 Degrees 21 Minutes 10 Seconds East 8.8 feet thence North 59 Degrees 12 Minutes 58 Seconds East 6.5 feet thence North 69 Degrees 41 Minutes 54 Seconds East 3.8 feet

thence North 82 Degrees 33 Minutes 24 Seconds East 5.3 feet more or less to **the ending point at:** 39 degrees 55 minutes 15.33 seconds North Latitude and -109 degrees 24 minutes 20.15 seconds West Longitude, which can be converted to mapping accuracy State Plane Utah Central Zone NAD 83 feet coordinates of X = 2,227,754.9 feet and Y = 7,146,797.8 feet.