Amended Acknowledgment and Amended Notice of Acknowledgment of Acceptance of R.S. 2477 Right-of-Way Grant Entry 2007014432 Book 1069 Page 387 392 \$0.00 27-DEC-07 01:01 RANDY \$IMMON\$ RECORDER, UINTAH COUNTY, UTAH GOVERNOR OF THE \$TATE OF UTAH \$TATE CAPITOL COMPLEX E220 F0 BOX 14220 Rec By: TONYA ATWOOD , DEPUTY

THE STATE OF UTAH

Entry 2007014432 Book 1069 Page 387

TO ALL WHOM THESE PRESENTS SHALL COME, Greeting:

Know ye, This is an Amended Acknowledgment and Amended Notice of Acknowledgment made under Utah Code Sections 72-5-309 through 310 inclusive, that the grant of the United States of America of "the right of way for the construction of highways over public lands, not reserved for public uses" under United States Revised Statutes 2477 (43 U.S.C. Section 932 (repealed October 21, 1976, with proviso recognizing the validity of rights-of-way already established)) was accepted for and on behalf of the State of Utah and its political subdivision Uintah County as it pertains to the highway located in Uintah County known as The Lane Road; County Road Number: 1160; State Geographic Information Database (SGID) Road Identification Number: RD243126. Total road length is 6.93 miles more or less.

This Amended Acknowledgment and Amended Notice of Acknowledgment supersedes the information contained in the Acknowledgment recorded at Ent 2006012544, Bk 1007, Beg Pg 385.

The reason for this Amended Acknowledgment and Amended Notice of Acknowledgment includes, but is not limited to, the fact that the road was constructed, mechanically, or by continuous use as a public highway for a period of at least ten years, over public lands not reserved for public uses, prior to the earlier of (a) the October 21, 1976 repeal of R.S. 2477 or (b) the date the servient estate was reserved for public uses.

This Amended Acknowledgment and Amended Notice of Acknowledgment applies only to the segments of the road that traverse land owned by the Bureau of Land Management, United States Department of the Interior, and does not apply to segments of the road that traverse land owned by any other person or entity. The State of Utah and its political subdivisions reserve the right to make further acknowledgments and notices of acknowledgment with regard to road segments that traverse land owned by other entities, including the United States of America, through one or more of its agencies.

A printed copy of a map showing the location of the road in said county is appended hereto as "Attachment 1," a printed copy of representative photos of the road is appended hereto as "Attachment 2," a printed copy of a description of the beginning and ending points of the entire road together with a list of Townships, Ranges and Sections that may be traversed by the road in said county is appended hereto as "Attachment 3," and a printed copy of the Road Centerline Description Cover Page(s) is appended hereto as "Attachment 4." The Appendices listed in "Attachment 4" that contain the actual road centerline descriptions are incorporated herein by reference.

A printed copy of this Amended Acknowledgment and Amended Notice of Acknowledgment, together with its Attachments and Appendices, may be viewed and/or obtained at the office of the Utah State Archives.

FinalNotice

Page 1 of 2 SGID Road Identification Number RD_ID: RD243126

An electronic copy of this Amended Acknowledgment and Amended Notice of Acknowledgment, together with its Attachments and Appendices, may be viewed and/or downloaded as read-only PDF (Portable Document Format) files via the Internet at http://recorded2477roads.utah.gov.

The owner of the servient estate in the land underlying the road-segments subject to this Amended Acknowledgment and Amended Notice is believed to be the United States of America through one or more of its agencies. Any of such agencies or any other person with a servient ownership claim or a competing dominant estate right-of-way ownership claim, may file a petition in the State District Court for Salt Lake County for a decision regarding the correctness of this Amended Acknowledgment. A claimant shall file a petition within sixty (60) days after receipt of this Notice.

In Witness Whereof, I, John Harja, the official designee of the Governor of the State of Utah, in conformity to the laws of the State (Utah Code Sections 72-5-308 through 310 inclusive), have caused this Amended Acknowledgment and Amended Notice of Acknowledgment to be made.


Signed by my hand in Salt Lake City, Utah, the 74 day of Second , 2007.

By the Governor's Designee

CERTIFICATION

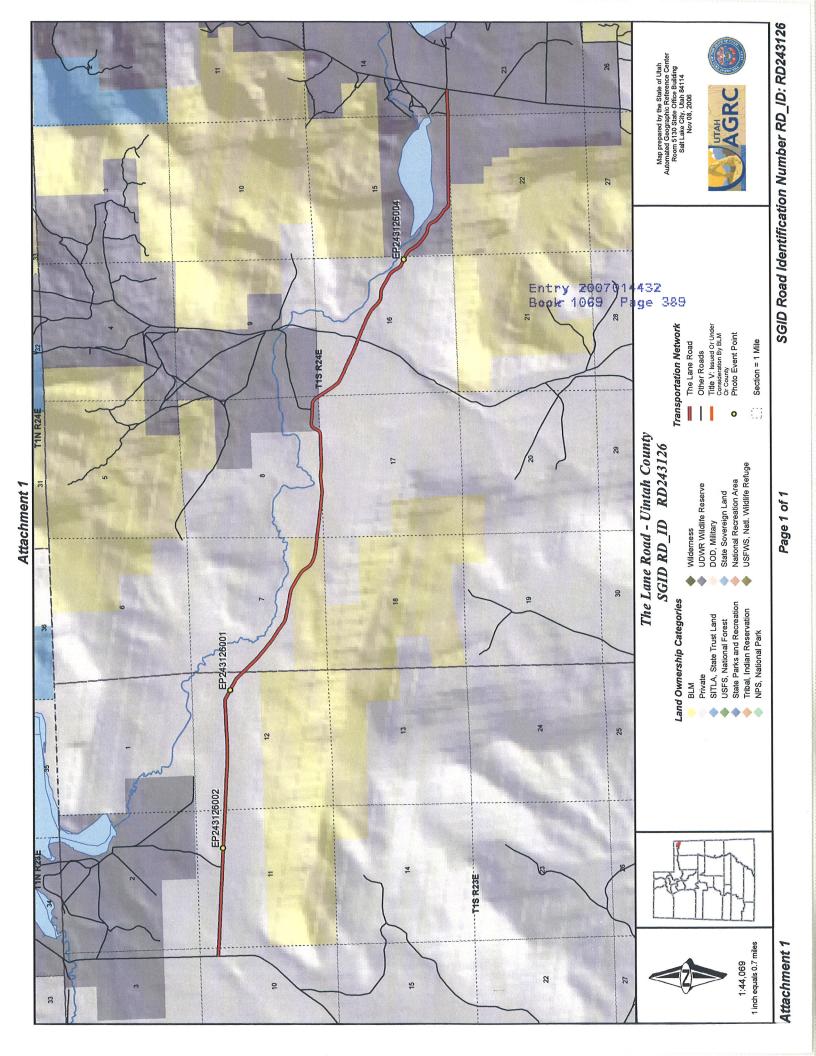
State of Utah)	
	: SS	
County of Salt Lake)	

I hereby certify that the signer of the foregoing document, John Harja, is personally known by me, has made a voluntary signature and taken an oath stating that he is the official designee of the Governor of the State of Utah and is authorized to sign this document on the Governor's behalf pursuant to Utah Code Section 72-5-309. He further vouched that, based upon information and belief, the facts alleged therein are true.




Dated this <u>7th</u> day of <u>December</u>, 200<u>7</u>. <u>Pamela Z. Blackban</u> Notary Public

Page 2 of 2 SGID Road Identification Number RD ID: RD243126



Attachment 2

Entry 2007014432 Book 1069 Page 390



Attachment 2

Page 1 of 1 SGID Road Identification Number RD_ID: RD243126

Entry 2007014432 Book 1069 Page 391

Attachment 3

Beginning & Ending Points and Township, Range, and Section References For:

Popular Name: The Lane Road County: Uintah County Road Number: 1160 State Geographic Information Database (SGID) Road Identification Number: RD243126. Total Road Length: 6.93 miles more or less.

Beginning at a point on the road centerline located at 40 degrees 45 minutes 12.84 seconds North Latitude and -109 degrees 18 minutes 56.22 seconds West Longitude, which can be converted to mapping accuracy State Plane Utah Central Zone NAD 83 feet coordinates of X = 2,245,576.3 feet and Y = 7,450,632.2 feet based on the US Survey Foot conversion.

Ending at a point on the road centerline located at 40 degrees 43 minutes 38.23 seconds North Latitude and -109 degrees 11 minutes 045.8 seconds West Longitude, which can be converted to mapping accuracy State Plane Utah Central Zone NAD 83 feet coordinates of X = 2,278,938.6 feet and Y = 7,441,891.4 feet based on the US Survey Foot conversion.

This road may traverse:

Township 1 South Range 23 East, Section(s) 10,11,12, Salt Lake Base & Meridian Township 1 South Range 24 East, Section(s) 7,8,15,16,17,22,23, Salt Lake Base & Meridian See Attachment 1 above for a cartographic depiction of the course of this road.

Attachment3

Attachment 4 Road Centerline Description Cover Page(s)

Popular Name: The Lane Road County: Uintah County Road Number: 1160 State Geographic Information Database (SGID) Road Identification Number: RD243126. Total Road Length: 6.93 miles more or less.

Centerline Descriptions Of Road-Segments That Cross Over Federally Owned Land, Derived From Global Positioning System Data And Cross-checked against USGS Digital Orthophoto Quadrangles Compiled By The Utah Automated Geographic Reference Center And Entered Into The State Geographic Information Database (SGID).

.

Road-Segments	Road-Segment	Believed Ownership	Approximate	See Attached
Listed by SGID	Numbers	Of Servient Estate	Segment	Appendix
Road Identification			Length	
Number (RD_ID)			8	
RD243126	001	PVT	2.82 Miles	(not shown)
RD243126	002	BLM	0.45 Miles	Α
RD243126	003	PVT	0.78 Miles	(not shown)
RD243126	004	ST	0.3 Miles	(not shown)
RD243126	005	PVT	1.24 Miles	(not shown)
RD243126	006	ST	1.34 Miles	(not shown)
		Total Road Length	6.93	

* Indicates that a Title V permit will be requested, is in process, or has been issued.

† Indicates that road-segments crossing Forest Service land are under consideration by the state and county as of the date of this Amended Acknowledgment and Amended Notice of Acknowledgment.

and a second of the second second

-

Appendix A to Attachment 4

Popular Name: The Lane Road County: Uintah County Road Number: 1160 State Geographic Information Database (SGID) Road Identification Number: RD243126. Road-Segment Number: 002 Road-Segment Length: 0.45 miles more or less. Believed owner of the land underlying this road-segment is: Bureau of Land Management.

The following description is based upon the geographic coordinate system using the NAD83 Datum. The source is GPS mapping grade data as indicated in the metadata and/or the transportation data model of the State of Utah Geographic Information Database (SGID).

The road-segment itself is the monument that is identified by its physical presence on the land. The location of said physical presence is closely approximated by mapping grade Global Positioning System (GPS) data. Said data are checked against the corresponding gray-scale 1-meter Digital Orthophoto Quadrangles published by the United States Geological Survey (USGS) to verify a reasonable degree of accuracy. In circumstances where accurate satellite signal acquisition is not possible, such as deep, narrow canyons or under a canopy of dense foliage, or where very sharp curves in the road make accuracy questionable, such portions of the road were digitized from the corresponding gray-scale 1-meter Digital Orthophoto Quadrangles published by the United States Geological Survey (USGS).

This road-segment may traverse: Township 1 South Range 24 East, Section(s) 7, Salt Lake Base & Meridian

The following description closely approximates the location of the centerline of the physical monument (The Lane Road)-- Segment 002 based on mapping grade Global Positioning System (GPS) data as defined above:

Beginning at a point on the road center line located at 40 degrees 44 minutes 042.1 seconds North Latitude and -109 degrees 15 minutes 54.29 seconds West Longitude, which can be converted to mapping accuracy State Plane Utah Central Zone NAD 83 feet coordinates of X = 2,259,651.7 feet and Y = 7,447,867.6 feet; thence the following courses along the said road center line:

thence South 70 Degrees 48 Minutes 21 Seconds East39.3 feetthence South 64 Degrees 36 Minutes 07 Seconds East48.4 feetthence South 62 Degrees 12 Minutes 15 Seconds East49.5 feetthence South 60 Degrees 05 Minutes 49 Seconds East50.4 feetthence South 60 Degrees 05 Minutes 58 Seconds East49.3 feetthence South 59 Degrees 16 Minutes 00 Seconds East47.1 feetthence South 59 Degrees 07 Minutes 24 Seconds East45.6 feetthence South 58 Degrees 09 Minutes 31 Seconds East42.4 feetthence South 59 Degrees 47 Minutes 19 Seconds East42.7 feetthence South 60 Degrees 00 Minutes 40 Seconds East42.9 feet

thence South 58 Degrees 57 Minutes 13 Seconds East 42.3 feet thence South 58 Degrees 23 Minutes 27 Seconds East 41 feet thence South 57 Degrees 08 Minutes 09 Seconds East 39.6 feet thence South 56 Degrees 28 Minutes 22 Seconds East 38.3 feet thence South 57 Degrees 01 Minutes 27 Seconds East 37.7 feet thence South 56 Degrees 10 Minutes 13 Seconds East 35.7 feet thence South 52 Degrees 19 Minutes 38 Seconds East 34.1 feet thence South 49 Degrees 13 Minutes 02 Seconds East 17 feet thence South 48 Degrees 18 Minutes 42 Seconds East 13.2 feet thence South 44 Degrees 49 Minutes 32 Seconds East 28.1 feet thence South 38 Degrees 57 Minutes 31 Seconds East 27.3 feet thence South 34 Degrees 57 Minutes 01 Seconds East 27.1 feet thence South 32 Degrees 05 Minutes 10 Seconds East 27.4 feet thence South 33 Degrees 02 Minutes 03 Seconds East 27.3 feet thence South 33 Degrees 02 Minutes 03 Seconds East 27.3 feet thence South 32 Degrees 39 Minutes 56 Seconds East 27.6 feet thence South 31 Degrees 57 Minutes 01 Seconds East 28.1 feet thence South 31 Degrees 57 Minutes 01 Seconds East 28.1 feet thence South 35 Degrees 40 Minutes 45 Seconds East 27.8 feet thence South 37 Degrees 56 Minutes 48 Seconds East 29 feet thence South 41 Degrees 14 Minutes 43 Seconds East 29.5 feet thence South 44 Degrees 25 Minutes 03 Seconds East 30.2 feet thence South 47 Degrees 25 Minutes 12 Seconds East 31.3 feet thence South 52 Degrees 50 Minutes 18 Seconds East 31.8 feet thence South 56 Degrees 27 Minutes 13 Seconds East 33.6 feet thence South 59 Degrees 03 Minutes 07 Seconds East 34.2 feet thence South 63 Degrees 02 Minutes 37 Seconds East 36.5 feet thence South 64 Degrees 38 Minutes 23 Seconds East 37.1 feet thence South 65 Degrees 01 Minutes 16 Seconds East 39.2 feet thence South 65 Degrees 51 Minutes 18 Seconds East 39.6 feet thence South 67 Degrees 23 Minutes 57 Seconds East 41.3 feet thence South 70 Degrees 07 Minutes 10 Seconds East 40.9 feet thence South 73 Degrees 17 Minutes 46 Seconds East 41.5 feet thence South 75 Degrees 55 Minutes 44 Seconds East 41 feet thence South 77 Degrees 16 Minutes 11 Seconds East 40.8 feet thence South 78 Degrees 59 Minutes 20 Seconds East 40.2 feet thence South 79 Degrees 54 Minutes 36 Seconds East 40 feet thence South 81 Degrees 18 Minutes 06 Seconds East 39.9 feet thence South 81 Degrees 46 Minutes 05 Seconds East 39.8 feet thence South 82 Degrees 14 Minutes 08 Seconds East 39.8 feet thence South 82 Degrees 34 Minutes 38 Seconds East 39.1 feet thence South 83 Degrees 03 Minutes 16 Seconds East 39 feet thence South 83 Degrees 31 Minutes 58 Seconds East 39 feet thence South 84 Degrees 26 Minutes 34 Seconds East 38.6 feet thence South 84 Degrees 00 Minutes 43 Seconds East 39 feet thence South 83 Degrees 28 Minutes 32 Seconds East 38.7 feet thence South 83 Degrees 31 Minutes 58 Seconds East 39 feet thence South 83 Degrees 28 Minutes 32 Seconds East 38.7 feet thence South 83 Degrees 54 Minutes 16 Seconds East 38.3 feet

thence South 83 Degrees 25 Minutes 02 Seconds East 38.3 feet

thence South 82 Degrees 34 Minutes 37 Seconds East 39.1 feet

thence South 84 Degrees 29 Minutes 00 Seconds East 35.6 feet more or less to **the ending point at:** 40 degrees 44 minutes 31.58 seconds North Latitude and -109 degrees 15 minutes 28.11 seconds West Longitude, which can be converted to mapping accuracy State Plane Utah Central Zone NAD 83 feet coordinates of X = 2,261,693.1 feet and Y = 7,446,853.8 feet.